

FPCR Environment and Design Ltd, Lockington Hall, Lockington, Derby, DE74 2RH • t: 01509 672772 • f: 01509 674565 • e: mail@fpcr.co.uk • w: www.fpcr.co.uk masterplanning • environmental assessment • landscape design • urban design • ecology • architecture • arboriculture

This drawing is the property of FPCR Environment and Design Ltd and is issued on the condition it is not reproduced, retained or disclosed to any unauthorised person, either wholly or in part without written consent of FPCR Environment

Ordnance Survey material - Crown Copyright. All rights reserved. Licence Number: 100019980 (Centremapslive.com)

Site Boundary



Bedfordshire / Hertfordshire County Boundary



Bloor Homes

Stubbocks Walk, North Hertfordshire

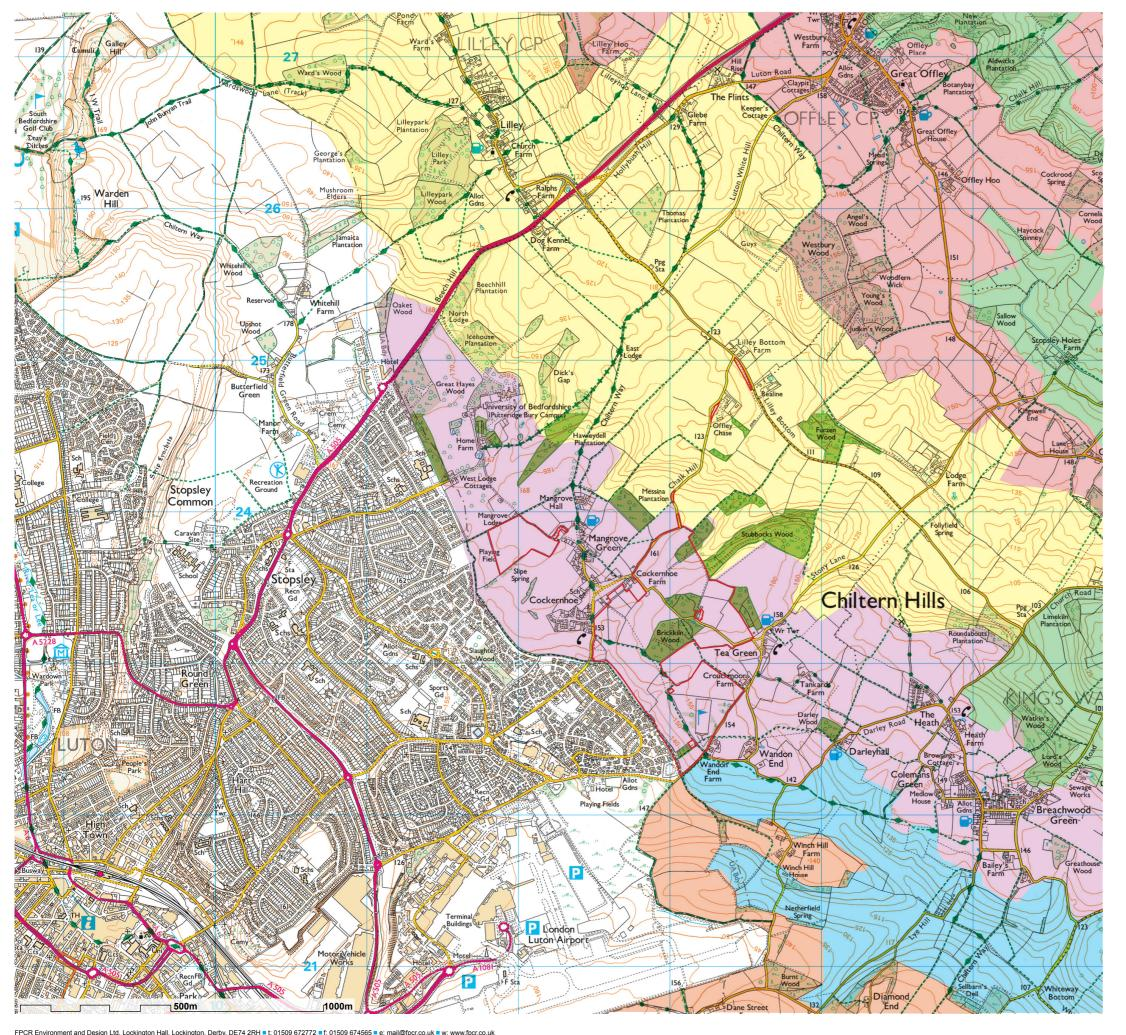
fpcr drawing title AERIAL PHOTOGRAPH



NTS @ A3 drawing / figure number

Figure 5.1

issue date 09 December 2016



This drawing is the property of FPCR Environment and Design Ltd and is issued on the condition it is not reproduced, retained or disclosed to any unauthorised person, either wholly or in part without written consent of FPCR Environment and Design Ltd.

Ordnance Survey material - Crown Copyright. All rights reserved. Licence Number: 100019980 (Centremapslive.com)

Site Boundary



Significant Mature Vegetation

## North Herts landscape Study (Character, Sensitivity & Capacity)

203

203 Whitwell Valley



211 Offley St Pauls Walden



212 Lilley Bottom



202 Breachwood Green Ridge



201 Kimpton and Whiteway Bottom



200 Peters Green Plateau

Note: All mapping extent lies within National Character Area (NCA) 110: Chilterns



Bloor Homes

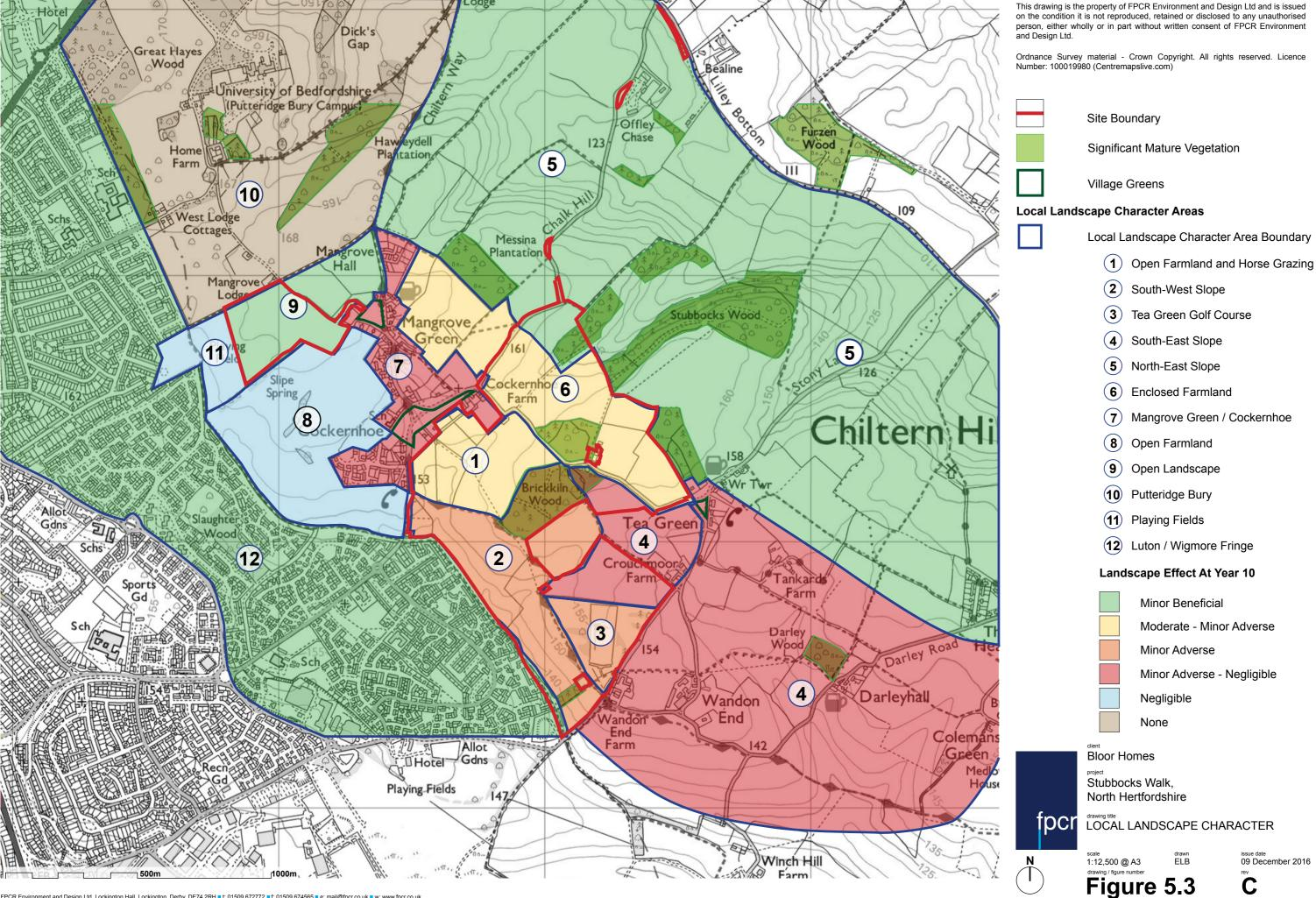
Stubbocks Walk, North Hertfordshire

TPCT NATIONAL & DISTRICT LANDSCAPE CHARACTER



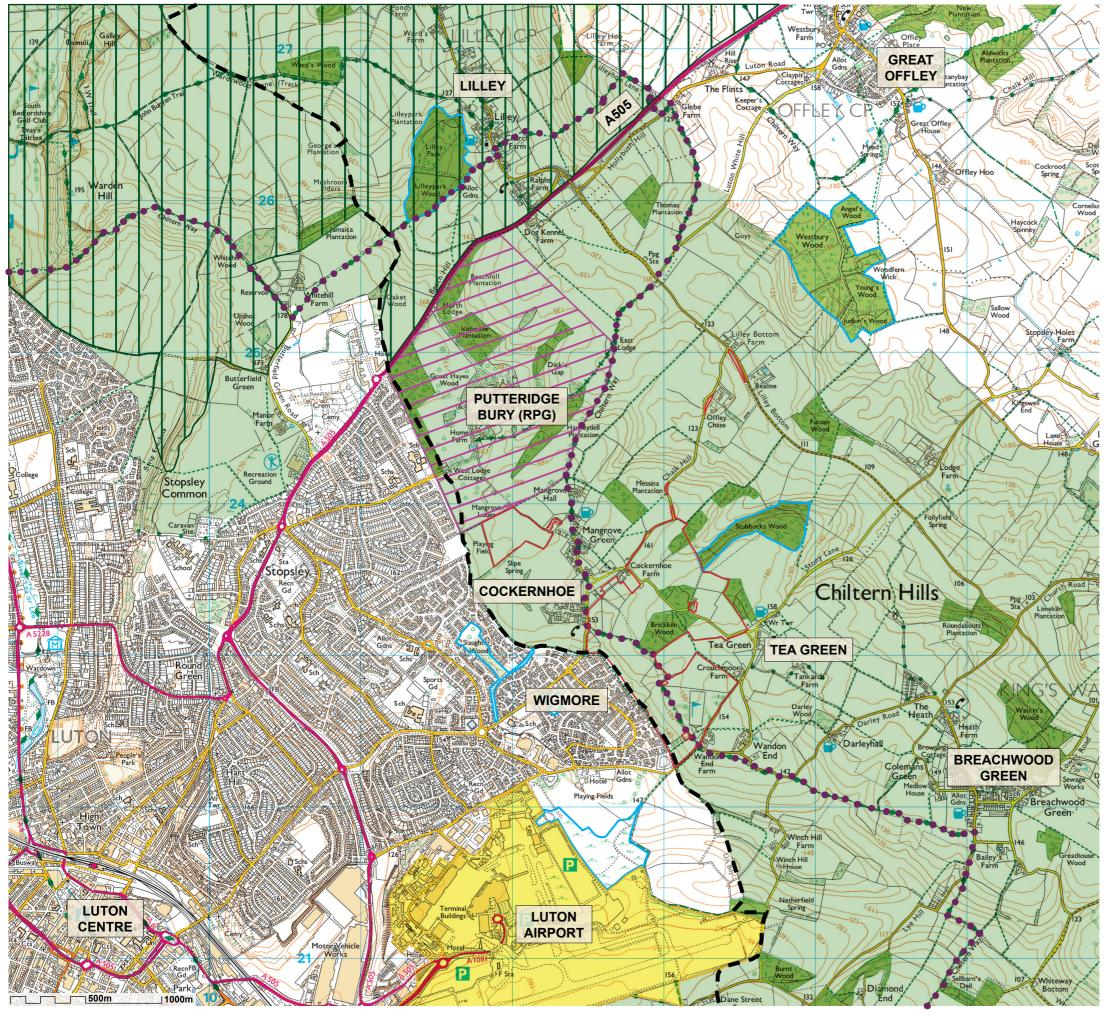
scale 1:25,000 @ A3 drawing / figure number drawn ELB issue date 09 December 2016

Figure 5.2



FPCR Environment and Design Ltd, Lockington Hall, Lockington, Derby, DE74 2RH • t: 01509 672772 • f: 01509 674565 • e: mail@fpcr.co.uk • w: www.fpcr.co.uk

masterplanning • environmental assessment • landscape design • urban design • ecology • architecture • arboriculture



This drawing is the property of FPCR Environment and Design Ltd and is issued on the condition it is not reproduced, retained or disclosed to any unauthorised person, either wholly or in part without written consent of FPCR Environment

Ordnance Survey material - Crown Copyright. All rights reserved. Licence Number: 100019980 (Centremapslive.com)

Bedfordshire / Hertfordshire **County Boundary** 

Site Boundary

Historic Parks & Gardens

Green Belt

Chiltern Hills AONB

National Inventory of Woodland and Trees (England)

Nature Reserves & Wildlife Sites

London Luton Airport (Luton BC)

Chiltern Way

Bloor Homes

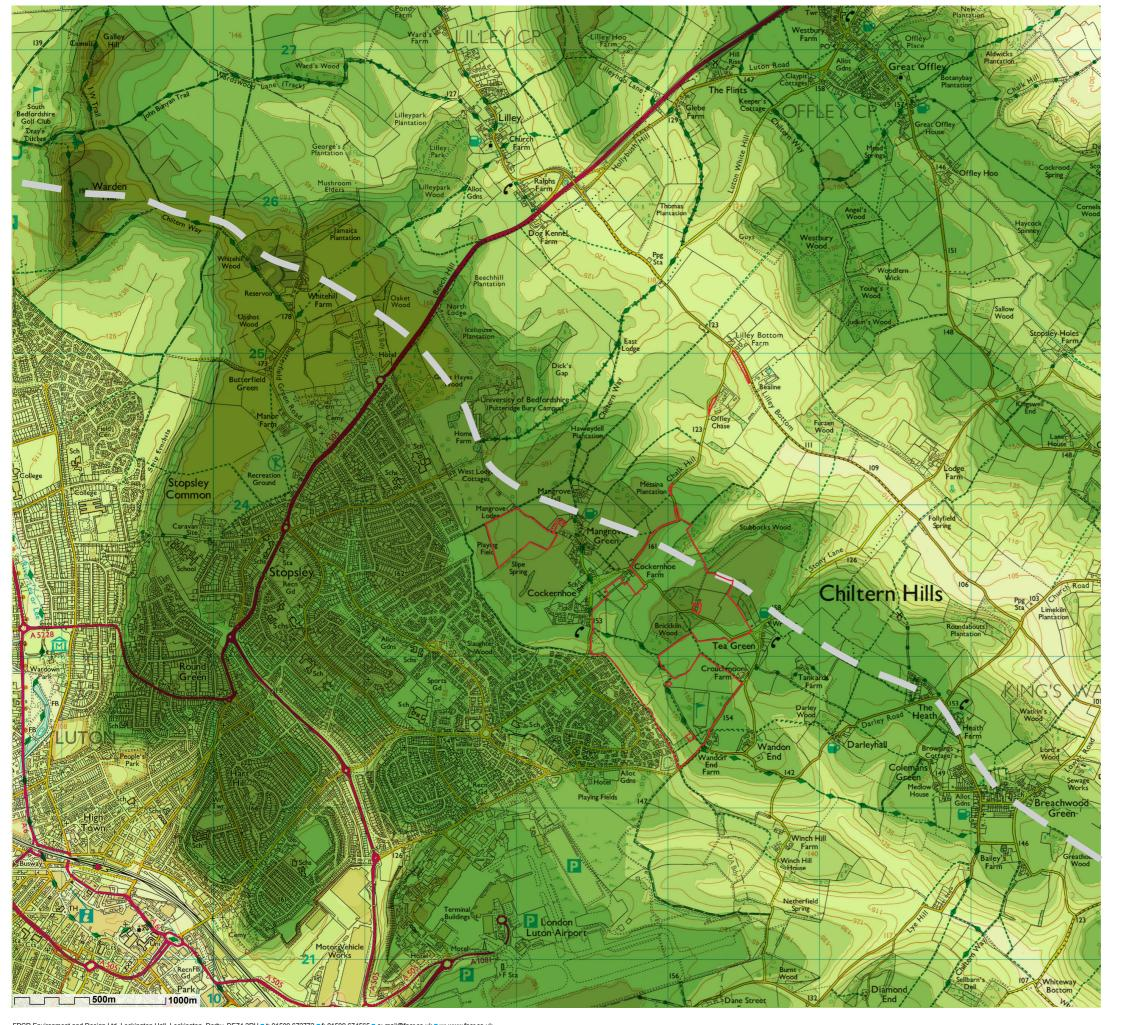
Stubbocks Walk, North Hertfordshire

fpcr drawing title LANDSCAPE DESIGNATIONS

scale 1:25,000 @ A3

issue date 09 December 2016

rigure 5.4



This drawing is the property of FPCR Environment and Design Ltd and is issued on the condition it is not reproduced, retained or disclosed to any unauthorised person, either wholly or in part without written consent of FPCR Environment

Ordnance Survey material - Crown Copyright. All rights reserved. Licence Number: 100019980 (Centremapslive.com)

Site Boundary 190m - 200m AOD 180m - 190m AOD 170m - 180m AOD 160m - 170m AOD 150m - 160m AOD 140m - 150m AOD 130m - 140m AOD 120m - 130m AOD 110m - 120m AOD 100m - 110m AOD



Bloor Homes

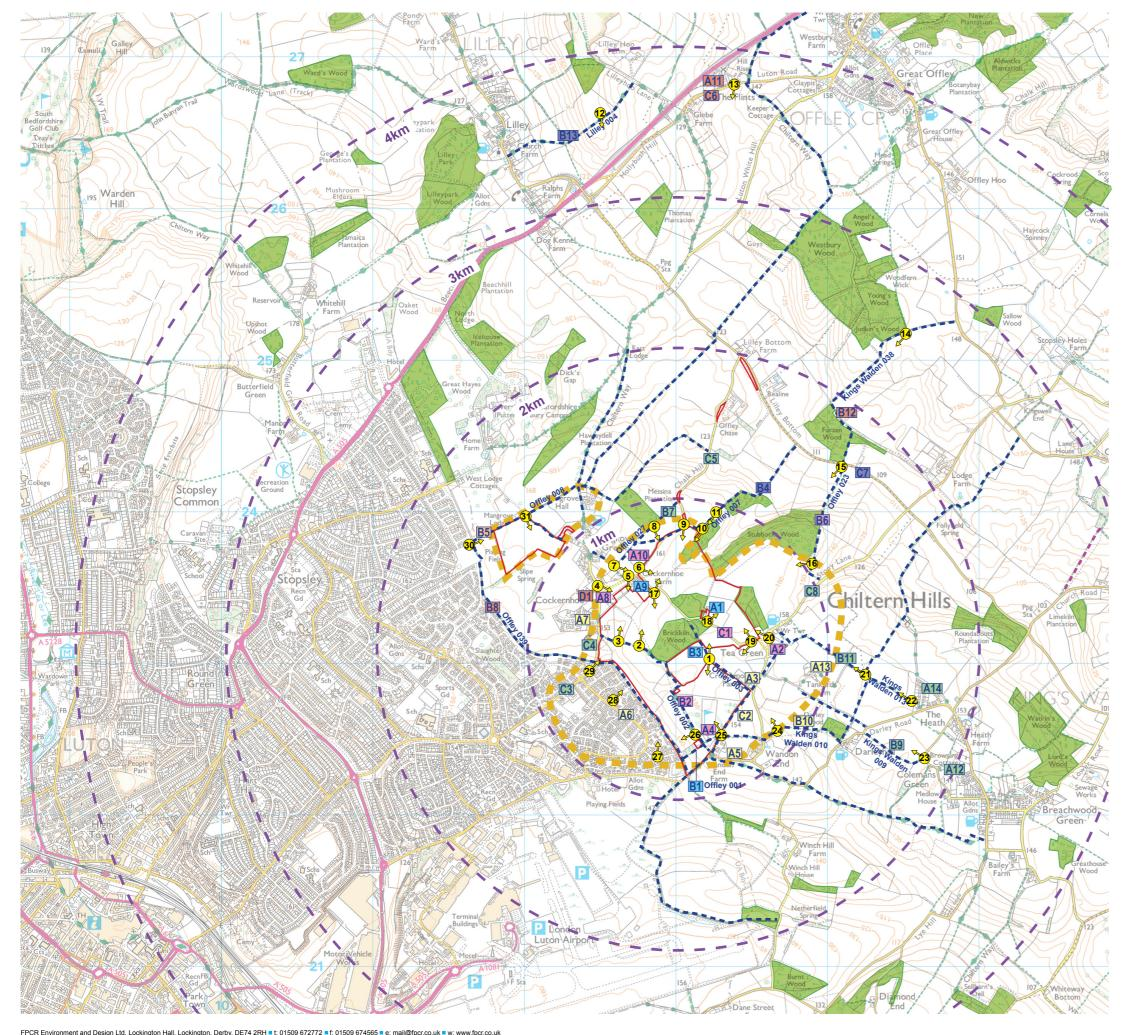
Ridgelines

Stubbocks Walk, North Hertfordshire



issue date 09 December 2016

scale drawn MST 1:25,000 @ A3 MST Higure 5.5



This drawing is the property of FPCR Environment and Design Ltd and is issued on the condition it is not reproduced, retained or disclosed to any unauthorised person, either wholly or in part without written consent of FPCR Environment

Ordnance Survey material - Crown Copyright. All rights reserved. Licence Number: 100019980 (Centremapslive.com)

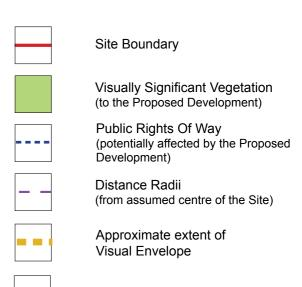








Photo Viewpoint Location

The visual envelope provides a representative boundary and representative area of visual influence.

Within the visual envelope, existing landscape and/ or physical features such as woodland planting and topographical variation provide localised screening effects.

Further distant views may occur outside the visual envelope, although the significance of these views is considered to be negligible as a result of the distance and intervening screening effects.



1:25,000 @ A3

issue date 09 December 2016

Figure 5.6



PHOTO VIEWPOINT 1A: View north from PRoW 'Offley 003'



PHOTO VIEWPOINT 1B: View south from PRoW 'Offley 003'



Stubbocks Walk, North Hertfordshire

PHOTO VIEWPOINTS 1A & 1B

issue date 14 June 2016

Scale NTS @ A3 ELB drawing / figure number Figure 5.7




PHOTO VIEWPOINT 2: View north from The Chiltern Way; PRoW 'Offley 002'




PHOTO VIEWPOINT 3: View north from The Chiltern Way; PRoW 'Offley 002'



Stubbocks Walk, North Hertfordshire

PHOTO VIEWPOINTS 2 & 3

issue date 14 June 2016

Scale AT ATRIANCE AND A SCALE ATRIANCE ATRIANCE

This drawing is the property of FPCR Environment and Design Ltd and is issued on the condition it is not reproduced, retained or disclosed to any unauthorised person, either wholly or in part without written consent of FPCR Environment



PHOTO VIEWPOINT 4: View south-east from footpath adjacent to Cockernhoe Primary School



PHOTO VIEWPOINT 5: View south-east from Luton Road



Bloor Homes

Stubbocks Walk, North Hertfordshire

PHOTO VIEWPOINTS 4 & 5

issue date 14 June 2016

NTS @ A3 ELB drawing / figure number Figure 5.9



PHOTO VIEWPOINT 6: View east from Chalk Hill adjacent to properties 79-80



PHOTO VIEWPOINT 7: View south-east from PRoW 'Offley 027'



Stubbocks Walk, North Hertfordshire

PHOTO VIEWPOINTS 6 & 7

issue date 14 June 2016

NTS @ A3 ELB
drawing / figure number
Figure 5.10



PHOTO VIEWPOINT 8: View south-east from PRoW 'Offley 027'




PHOTO VIEWPOINT 9: View south from Chalk Hill

Bloor Homes

Stubbocks Walk, North Hertfordshire

PHOTO VIEWPOINTS 8 & 9

issue date 14 June 2016

Scale
NTS @ A3
drawing / figure number
Figure 5.11



PHOTO VIEWPOINT 10: View south-west from PRoW 'Offley 007'



PHOTO VIEWPOINT 11: View south-west from PRoW 'Offley 007'



Stubbocks Walk, North Hertfordshire

PHOTO VIEWPOINTS 10 & 11

issue date 14 June 2016

NTS @ A3 ELB
drawing / figure number
Figure 5.12