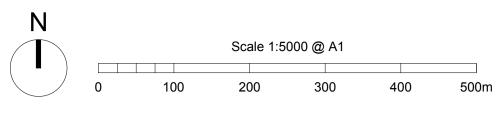


Bloor Homes Stubbocks Walk North Hertfordshire

SITE LOCATION

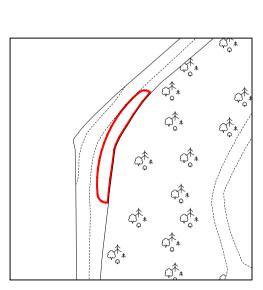


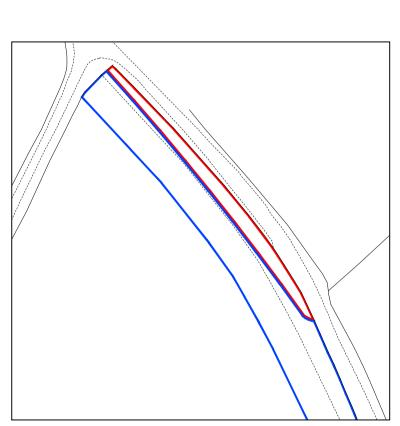
## NOTES

- All dimensions to be verified on site. Do not scale from this drawing.
  This drawing is the property of FPCR Environment and Design Ltd. and is used on the condition it is not reproduced, retained or disclosed to any unauthorised person, either wholly or in part without written consent of FPCR Environment and Design Ltd.
  Ordnance survey material supplied by client.

Site Boundary

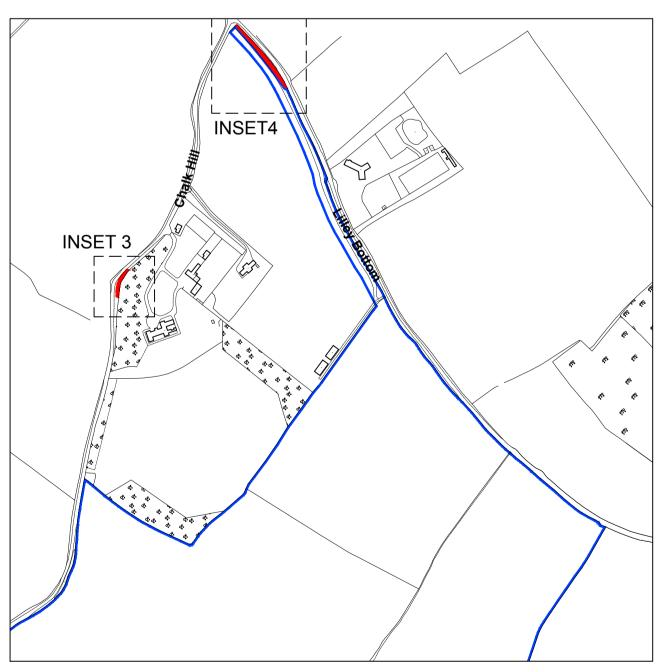
## Land under the control of the applicant





INSET 3: CHALK HILL Scale 1:1250 @ A1

**INSET 4: LILLEY BOTTOM** Scale 1:1250 @ A1



CHALK HILL IMPROVEMENTS Scale 1:5000 @ A1





nental assessment landscape design 🗧 architecture Lockington arboriculture Derby DE74 2RH

urban design FPCR Environment and Design Ltd ecology Lockington Hall

> t: 01509 672772 f: 01509 674565 e: mail@fpcr.co.uk w: www.fpcr.co.uk